





DMCSEE 2009-2012

DMCSEE – Drought Management Centre for South East Europe

WP2: Presentation of dissemination activities for Serbian partners

Project partners: UNSFA - University of Novi Sad, faculty of Agriculture



and

RHMSS - Republic Hydrometeorological Service of Serbia



Period: November, 2009 to November 2010







1. Participation in the DMCSEE website forming, end of 2009

A short profile of the UNSFA and its logo

A list of the most important stakeholders

SECTOR	Organisation/Company	Department			
	Executive Council of the Autonomous Province of Vojvodina	Provincial Secretariat of Agriculture, Water Managemer			
Agriculture	Public water management company Vode Vojvodine	Department for Development			
	SOJAPROTEIN A.D.	Technical and development			
	City of Novi Sad	GRADSKA UPRAVA ZA ZAŠTITU ŽIVOTNE SREDINE Grad No			
	Institut za istraživanja u poljoprivredi "Srbija"				
	Institute of lowland forestry and environment				
	Executive Council of the Autonomous Province of Vojvodina	Provincial Secretariat for environmental protection and			
	PIK BEČEJ POLJOPRIVREDA A.D.				
Energy	Executive Council of the Autonomous Province of Vojvodina	Provincial Secretariat for Energy and Mineral Resource			

All roose of the Organization	University of Novi Sal, Parally of Agencilians, Department of Water Nanageneral
Legal diabat	docerned to public last
address:	Trg Dopinga Obraditvica II
Constant permit	Adda Salivas
Webate	tety//gollumann/

Bief description of the organization:

WHATEGETY OF BOHTSAD, Serbia, is a governmental institution located in the city at Novi Said (200,000 inhabitant), capital of Vapodina Province of Serbia, the mast preductive septouthnal were infre country.

PACIE/IT OF AGPICIE/INFE, function in 1954, with the own to escupe specialists within the field of agriculture, to develop research and carefidds in both developing and increasing of agriculture production.

Fandline Bacados, sciente ani resenci-vest, considere est copesitor with the secondry. *Res. et al.* **Fapers:** monotal 200 distets: to be new resides and year, 622 engineers, 625 graduate engineers, 615 positistis, 601 Madars of Science, 825 positistis of Science. *American of Engineers*, 500. There end 3 graduates, 72 accelerator protectors, 23 accelerator protectors, 24 accelerator protectors, 24 accelerator protectors, 24 accelerator protectors, 25 accelerator, 26 acc

BEARTINE AT OF MATER BARAGEMENT, of the faculty of Agriculture. The Department has significant controls, miscolarum and protections in hologonation monitoring, manyong and managing water matural recorders in tripping in Processe.

Grapping Zignetilies: Mars role caused by densite change (front and mouth) environment in the prevention, activational change and register private development, front isk (assumer); harried many, size maps and nite management planning, the doctors and and the size aspect of the private size of the size of the size of the size of the and the maps, water quade modeling, whited constraints, have restation planning, there and the maps, water quade modeling, whited constraints, have restation planning, there and the size of the size o

But Arctist Republics application of OSI and tracks software to integrated water and coltopocol monopolistic. The case of new technologies, such is distributed and provide time scarings of thormation adduct flow, policitor, integration, etc., and new efficient ending with the problems of sublic notes nanoponent comparises in the Section and elicitatrics cantides, as well. The application of voter goodly model - performance medicine of the spensoring and transmonstrain of policiton and estimation of the and gradientic capacity of the Holosophene DDD (devalue-) <u>Tips</u> (branche) in Sentis . First anivality was based on applications at survey well moves compared spatiency (VMS), NMS, NMS, 2014, 20

DoolsFit stat/ involving 12 PR D , 3 M So , 4 B So , and it supporting stat/

Role in the DIVISIE Project:

UEP Area significant development, consistent and an excession is adoptioned in a reventioner, and analyzing of memory provides and a consecutive Section Section (a) is a provide the formation of the initial memory and a section of the section of the section of the approximation of the animal section of the AL interaction of the section of the section of during and animal section development, diverging the the section of the section of the approximation of the section of the section of the section of the section of the animal section of the section of the section of the section of the section and animal section of the section of the section of the section of the section and approximation of the section of the section of the section of the section and the section of the section memory section of the sect

Legs of the Organisation:



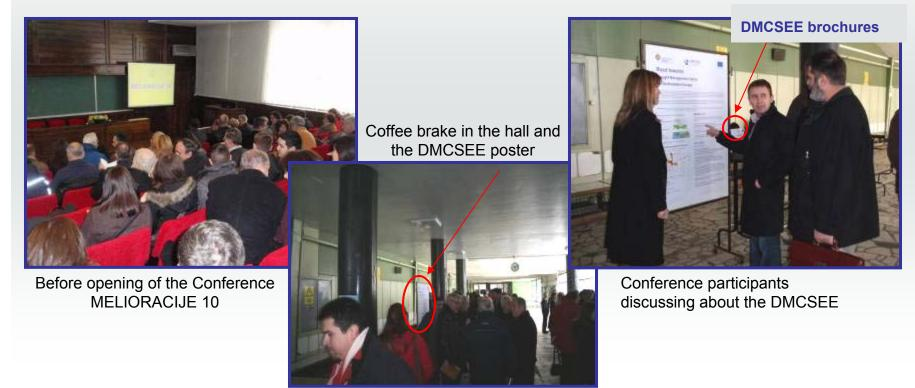
	PIN DECEJ POLJOPNIVNEDA A.D.								
	Executive Council of the Autonomous Province of Vojvodina	Provincial Secretariat for Energy and Mineral Resources	Ra	idoslav Strikovic	Bul. M.Pupina 16, 21000 Novi Sad, Serbia	00 381 21 4874337	00 38121 456 653	psemr@vojvodina.gov.rs	
Energy									







2. Presentation of the DMCSEE at the Conference MELIORACIJE 10 Held in: Novi Sad, Serbia, 28.01.2010.



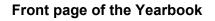






3. Presentation of the DMCSEE project in the Yearbook "Vojvodna Waters 2009" Novi Sad, Serbia, beginning of the 2010







The article published in the Yearbook







4. Presentation of the DMCSEE project at the Press conference, Novi Sad Fair, Serbia, 18.05.2010.



Start up of the press conference







Media representatives recording the event

Brochures distributed during the event







RHMSS's dissemination activities:

1. Presentation of the DMCSEE at the 7th INTERNATIONAL FAIR of ENVIRONMENTAL PROTECTION – ECOFair, Belgrade, Serbia, 13th-15th October 2010



The bench of the RHMSS at the fair

Brochures of the DMCSEE at the bench









RHMSS's dissemination activities:

2. Presentation of the DMCSEE at the Southeastern-European Subregional Seminar: "Mapping and Policy Orientation for Adaptation to Climate

Change", Belgrade, Serbia, 28th of April, 2010









RHMSS's dissemination activities:

3. Mailing of DMCSEE E-Newsletter no.1, Belgrade, Serbia, 1st September 2010

DMCSEE stakeholder			
list - Serbia			
SECTOR	Organisation/Company	Contact Person	email
	Ministry of agriculture, forestry and water resources management	Miloš Milovanović	milos.milovanovic@minpolj.gov.rs
	Ministry of agriculture, forestry and water resources management	mr Milan Stegić	milan.stegic@minpoli.gov.rs
		Aleksandar Prodanović	a.prodanovic@minpolj.gov.rs
	Public water management company "Srbijavode"	dr Nikola Marjanović	office@srbijavode.rs
Agriculture	University of Belgrade - Faculty of agriculture	dr Đorđe Glamočlija	lami@agrif.bg.ac.rs
	University of Belgrade - Faculty of agriculture	dr Nevenka Đurović	maransn@agrif.bg.ac.rs
	Maize research institute "Zemun Polie"	dr Violeta Andjelković	mri@mrizp.rs
	Centre for agricultural and technological research	dr Dejan Dodig	czpiti@ptt.rs
	Institute for plant protection and environment	dr Veljko Gavrilović	vqavrilo@yahoo.com
	Institute PKB "INI-Agroekonomik"	dr Živorad Gajić	
	Serbian chember of commerce	Milan Prostran	polioprivreda@pks.rs
	Cooperative union of Serbia	Jasmina Karan Pančić	
		dr Stanimir Kostadinov	jasna@zss.co.rs
	University of Belgrade - Faculty of forestry		kost@eunet.rs
	Institute of Field and Vegetable Crops	Dr Radivoje Jevtić Dr Novica Mladenov	radivoje.jevtic@ifcvns.ns.ac.rs
	Institute of Field and Vegetable Crops	Aleksandar Vesić (Min. ass.)	novica.mladenov@ifvcns.ns.ac.rs aleksandar.vesic@ekoplan.gov.rs
	Ministry of Environment and Spatial Planning		
	Ministry of Environment and Spatial Planning	Nebojša Pokimica (Min ass.)	nebojsa.pokimica@ekoplan.gov.rs
	Serbian chember of commerce	Miloš Bugarin	milos.bugarin@pks.co.rs
	Serbian chember of commerce	Mr Dušan Stokić	dusan.stokic@pks.co.rs
	JP "SRBIJAŠUME"	Igor Braunović (Dep. Dir.)	kabinet@srbijasume.rs
	JP "SRBIJAŠUME"	Aleksandar Vasiljević	razvoj@srbijasume.rs
Energy	Public Enterprise "EPS" ("Electric power industry of Serbia")		p.radosavljevic@djerdap.rs
	Energy Agency of the Republic of Serbia	Ljubo Mačić	ljubo.macic@aers.org.rs
	Electric Power Industry of Serbia	Dragomir Marković (Dir.)	dragomir.markovic@eps.rs
	Electric Power Industry of Serbia	Mihajlo Gavrić	mihajlo.gavric@eps.rs
	Electric Power Industry of Serbia	Tomislav Papić	tomislav.papic@ev.rs
	Ministry of Mining and Energy	Biljana Ramić	biljana.ramic@mre.gov.rs
	Ministry of Mining and Energy	Jelena Blažić	jelena.blazic@mre.gov.rs
	NIS a.d. Novi Sad	Kiril Kravčenko (Dir.)	office@nis.rs
Tourism			
rourism			
	International and the fact and the strength of the second	Jasna Muškatirović	
Traffic [*]	Inland waterways maintaice and development agency	Jasha Wuskatirovic	jmuskatirovic@plovput.rs
*recommended addition			
UNSFA - addition			
SECTOR	Organisation/Company	Contact Person	email
	Executive Council of the Autonomous Province of Vojvodina	dr Jovan Tabakov	jovan.tabakov@vojvodina.sr.gov.yu
	Public water management company Vode Vojvodine	Janos Mickei	office@vodevojvodine.rs
	SOJAPROTEIN A.D.		trs@soyaprotein.com
Agriculture	City of Novi Sad		office@environovisad.org.rs
		dr Milan Rakićević	
	Institute of lowland forestry and environment		ilfe@uns.ac.rs, www.ilfe.org
	Executive Council of the Autonomous Province of Vojvodina	dr Slobodan Puzovic	ekolog@vojvodina.gov.rs
	PIK BEČEJ POLJOPRIVREDA A.D.		office@pikbecej.rs
-	Executive Council of the Autonomous Province of Vojvodina	Radoslav Strikovic	psemr@vojvodina.gov.rs
Energy			
Tourism			

A list of stakeholders to whom the newsletter was sent








Drought Management Centre for Southeastern Europe



01 MARCH 2010



IN THIS ISSUE:

- 1. Introduction
- 2. Recent status of drought
- 3. Drought monitoring one of central tasks of the DMCSEE project
- 4. Recent events

South East Europe Transnational Cooperation Programme

The project DMCSEE is co-financed by the EU through

- 5. Forthcoming actions
- 6. Profile of 2 DMCSEE Partners







Introduction

01 MARCH 2010

IN THIS ISSUE:

- 1. Introduction
- 2. Recent status of drought
- Drought monitoring one of central tasks of the DMCSEE project
- 4. Recent events
- 5. Forthcoming actions
- 6. Profile of 2 DMCSEE Partners

Fresh water is one of the most important natural resources. Availability of fresh water is defined by the weather and climate of a certain area. Unfavourable shortterm or long-term weather conditions are among the major reasons for the migration of people across the Earth, while searching for better living conditions. Southeastern Europe is not affected as severely as some other parts in the world; however, drought occurrence designates areas with



insufficient water resources also in this region. There is a long history of droughts in the area and these events will continue to occur in the future, possibly with increasing impacts, due to foreseen climate change and increasing climate variability.

Southeastern Europe has confronted severe, long-lasting drought episodes in the last decades. It became evident that actions to mitigate negative impacts have to be taken. A proposal to establish Drought Management Centre for Southeastern Europe (DMCSEE) was elaborated by several international organizations and finalised by the Environmental Agency of Slovenia. The main aim of this project is to improve drought preparedness by elaboration of risk assessment and early warning system and to reduce drought impacts. DMCSEE Project will achieve this aim through several specific objectives:



- Preparation of regional drought monitoring, analysis and early warning products that should be available on a near real-time basis to relevant users.
- Assessment of regional vulnerability (mainly in agriculture) to drought impacts should raise awareness of possible drought impacts.
- Organization of training events and national seminars that will improve drought preparedness, monitoring and management in participating countries.

One of the most important tasks (formulated among project deliverables) is to make sure that developed products remain in operation after the termination of project.

The Project is coordinated by the Environmental agency of Slovenia. There are altogether 15 partners from 9 SEE countries participating in the project. 8 of them are national meteorological services, which will take care of the implementation of near real time drought monitoring products. Other partners are agricultural universities and institutes, regional and national water authorities and regional developmental agencies. These partners have had experience with drought impacts. All the partners will work together to prepare an effective and risk-based regional drought monitoring system.







Recent status of drought

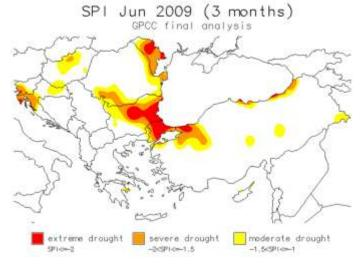
01 MARCH 2010

IN THIS ISSUE:

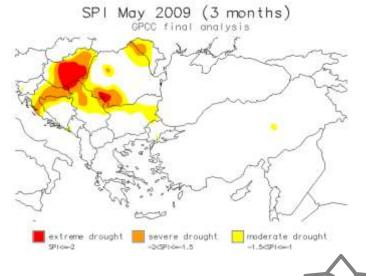
- 1. Introduction
- 2. Recent status of drought
- Drought monitoring one of central tasks of the DMCSEE project
- 4. Recent events
- 5. Forthcoming actions
- 6. Profile of 2 DMCSEE Partners

In the last three months of the year 2009, precipitation amounts seem to be close to normal values with respect to long year average. None of the last three months demonstrated important short or medium term deviation; this is demonstrated by 3-months SPI index calculated for October-December period.

Year 2009 in general was not so favourable. Summer and spring situation brought troubles to some parts of the region. In early summer, the eastern part of the Balkan peninsula (mainly eastern Bulgaria) experienced severe negative anomaly of precipitation. As reported by BTA, yield of some crops was reduced up to 30% and some settlements experienced reduced water supply regime. SPI Dec 2009 (3 months) GPCC first-guess analysis GPCC first-guess analys



Earlier in 2009, parts of the Carpathian basin experienced severe drought. Croatian »dnevnik.hr« reported up to 35% losses in agricultural region of Slavonia. According to the Budapest business journal, 17 million euro relief was needed in order to compensate and alleviate drought damage in agriculture.









Drought monitoring one of central tasks of the DMCSEE project



IN THIS ISSUE:

- 1. Introduction
- 2. Recent status of drought
- 3. Drought monitoring one of central tasks of the DMCSEE project (1/2)
- 4. Recent events
- 5. Forthcoming actions
- 6. Profile of 2 DMCSEE Partners

The project DMCSEE is co-financed by the EU through South East Europe Transnational Cooperation Programme




Since even bare definition of drought onset, duration and severity is complex and very different for various economic and social sectors, drought monitoring is not a straightforward task. It is not possible to monitor the development of drought by using single meteorological parameter. The most frequently implemented solution to this problem is to combine various parameters into drought indicators which enable us to follow drought and its developing characteristics. DMCSEE project is approaching this problem by using standard and well known tools. One of the fundamental missions of DMCSEE is to integrate drought indicators in effective drought monitoring system, which will enable the identification of regions, experiencing drought conditions.

Drought consequences accumulate slowly and through long periods of time. In general, there are four different types of drought:

meteorological, agricultural, hydrological and socio-economic drought. Each type requires adjusted approach in order to be monitored. Meteorological drought depends only on precipitation deficit and on the duration of the period with precipitation deficit. Agricultural drought refers to situations with insufficient soil moisture levels to meet the plant needs for water during vegetation period. Soil moisture and related severity of agricultural drought are related mainly to precipitation deficit and other parameters (wind, high temperatures) that cause soil dryness. Hydrological drought occurs after longer periods of precipitation deficit (normally it occurs after meteorological and agricultural

drought). Socio-economic drought occurs when water deficiency starts to affect human life; it connects economic standards with elements of meteorological, agricultural and hydrological drought.

Standardized Precipitation Index (SPI) is a relatively recently developed drought index, which is based solely on long term precipitation data. It represents the transformation of the precipitation time series into standardized variable. Beside standardization, its main advantages



are simplicity and variable time scale which can cover all instances of drought impacts. Due to its favourable characteristics it is promoted by WMO as one of the standard tools that should be calculated and published worldwide. DMCSEE approach is to create a network of partner institutions with the capacity to provide their users with SPI calculations.

Another approach to the assessment of drought situation is the use of ratio of the annual precipitation amount and the annual derived variables related to evapotranspiration. One of the indices with described characteristics and regional origin is the Palfai Aridity Index (PAI).








Drought monitoring one of central tasks of the DMCSEE project

01 MARCH 2010

IN THIS ISSUE:

- 1. Introduction
- 2. Recent status of drought
- 3. Drought monitoring one of central tasks of the DMCSEE project (2/2)
- 4. Recent events
- 5. Forthcoming actions
- 6. Profile of 2 DMCSEE Partners



PAI offers even some forecasting possibilities; using long term precipitation and temperature forecast (or simply climatological conditions). PAI provides an outlook of the situation until the end of the year based on the given spring conditions. SPI and PAI were chosen to be the first drought indicators implemented in the framework of DMCSEE project. It is our hope that the combination of them with some additional data (such as satellitebased snow pack water equivalent estimation) will prove to be useful. There are other tools that might be potentially implemented, if necessity occurs (such as limited area atmospheric models used as an analyzing tool, point water balance models, water demand calculations etc.).







Recent events

DMCSEE Kick-off Meeting

Date: 16th - 18th September

Location: OMSZ, Kitaibel Pálu. 1., Budapest, Hungary

The kick-off meeting of DMCSEE took place between 16th – 18th September in OMSZ's headquarters in Budapest.

During the kick-off meeting the procedures of preparation of the partners' inputs and communication between LP, WP leaders, task leaders and other partners were defined. Reporting and administrative issues were presented and finalised.




The content of each WP was analysed; the communication strategy and the means to achieve it were discussed.

Conclusions were reached, the role of each partner was defined and the "to do list" for the following activities accompanied with deadlines for each WP was prepared.



















Jointly for our common future

U1 MARCH 2010

IN THIS ISSUE:

- 1. Introduction
- 2. Recent status of drought
- Drought monitoring one of central tasks of the DMCSEE project
- 4. Recent events (1/
- 5. Forthcoming actions
- 6. Profile of 2 DMCSEE Partners







Recent events

2nd DMCSEE Meeting

Date: February 1st-2nd

Location: OMSZ, Kitaibel Pál u. 1., Budapest, Hungary

The 2nd DMCSEE Consortium Meeting took place at the headquarters of the Hungarian meteorological service (OMSZ) in Budapest, Hungary, between 1st and 2nd February 2010. During the meeting an overview of the project activities from kick-off meeting (September 2009) until the 2nd meeting was made. Reporting procedures and deadlines were presented and a reporting workshop was organized by the lead partner's subcontractor Alianta. The updated Management Plan was presented as well as



administrative and reporting procedures for ERDF and IPA partners. DMCSEE's website and intranet was presented by the project partner GEORAMA to the consortium. The already implemented dissemination activities were presented and the implementation and monitoring of the Communication Plan was discussed. All work package leaders participated at the Quality Management Board meeting. Work on work packages dealing with drought monitoring (WP3), risk assessment (WP4) and training (WP5) was discussed and deadlines for each task were set.

The work and deadlines were presented on the next day to all partners.

OMSZ and the Agricultural University of Athens (AUA) who lead WP3 and WP4) presented the work that had been done until then and analysed the steps that should be undertaken by all partners for the proceeding of the project. Presentations were followed by discussion; throughout the meeting the partners had the opportunity to present what they had done on the project until then and what their experiences were. Finally, conclusions and "to do list" were defined and the internal deadlines were set.









IN THIS ISSUE:

- 1. Introduction
- 2. Recent status of drought
- 3. Drought monitoring one of central tasks of the DMCSEE project
- 4. Recent events (2/3)
- 5. Forthcoming actions
- 6. Profile of 2 DMCSEE Partners

The project DMCSEE is co-financed by the EU through South East Europe Transnational Cooperation Programme







Recent events

01 MARCH 2010

IN THIS ISSUE:

- 1. Introduction
- 2. Recent status of drought
- 3. Drought monitoring one of central tasks of the DMCSEE project
- 4. Recent events (3/3)
- 5. Forthcoming actions

6. Profile of 2 DMCSEE Partners

Training on Climatological Homogenization and Interpolation Methods

Date: February 2nd – 5th

Location: OMSZ, Kitaibel Pál u. 1., Budapest, Hungary



The main aim of the training that followed the meeting was to improve knowledge and capacities of DMCSEE project partners in climatological practices which are necessary for drought monitoring. Since drought is usually defined as deviation from "normal conditions", it is crucial to ensure good knowledge of "normal conditions" and a capacity to analyse deviations.

Homogenization as a technique for elimination of features in data series that are not connected to the

climate was introduced by **Olivier Mestre** from Meteo-France, one of leading scientists in this field. Comprehensive theoretical introduction was followed by practical examples of temperature and precipitation data treatment.

Introduction was followed by practical work using MASH software, developed by Hungarian meteorological service (OMSZ) and presented by **Tamas Szentimrey**. One of advantages of the MASH software (which is available for project partners and was distributed to the participants during the training) is a large degree of automatisation.

The second part of the workshop started with a presentation of SAGA GIS software, which was presented by **Akos Nemeth** from OMSZ. Spatial manipulation and presentation of drought monitoring products often require use of GIS software. SAGA GIS is a free software and therefore available for everybody. SAGA was also distributed to participants.

Lectures on spatial interpolation started with a presentation of **Mojca Dolinar** from the Environmental Agency of Slovenia (EARS). She has presented standard applications of geostatistics for spatial interpolation of climatological and drought monitoring data. Next lecturer, **Reinhardt Schiemann** from Meteo Swiss, presented some more advanced applications mainly for complex terrain.

The practical part of the interpolation session was opened by an introduction to optimal

interpolation with emphasis on SPI interpolation by **Tamas Szentimrey** and followed by **Zita Bihari** from OMSZ who presented MISH software. MISH is a software, developed by OMSZ which applies

statistical interpolation technique with use of past data; that makes it particularly useful for

meteorological applications such as drought monitoring.

The last lecture, given by **Gregor Gregori** from EARS summarized expectations within the project. He has provided participants with further examples and demonstrations of drought monitoring products along with a few hints of how to proceed with project work.









Forthcoming actions

BALWOIS Conference

The Fourth International Scientific Conference BALWOIS 2010 will be held in Ohrid (FYROM) from 25 to 29 May 2010.

The purpose of the conference is to provide a solutions-based forum and to exchange information regarding research activities and plans for studying the relationship between climate and environment to improve the quantity and quality of water, and engineering, and



current policies from state and federal agencies. Attendees will include scientists and engineers, managers, legislators, and policy makers responsible for issues dealing with water. It is the intent of this conference to bring forward the concerns and impending problems (and offer solutions) that are developing with regards to the availability and quality of water, and the consequences to aquatic ecosystems and human environment, not only at the Balkan scale, but wider.

BALWOIS 2010 is a platform for creating partnerships in solving water scarcity problems, floods, droughts, environmental degradation and risk affecting different regions. The conference is designed to facilitate sharing of experiences in water issues and management through the presentation of scientific and technical papers and posters on planning research and development activities.

A specific session will be dedicated to DMCSEE project; it will focus on drought monitoring and related risks mitigation.

For more information please visit www.balwois.com



3rd DMCSEE meeting and Training on irrigation scheduling systems

3rd DMCSEE meeting and Training on irrigation scheduling systems will take place between 7th and 11th June 2010. Training will be dedicated to work on ISAREG model. ISAREG is a simulation tool for computing the soil water balance, generating alternative irrigation schedules and evaluating the respective impacts on crop yields. It can potentially also be applied as a tool to monitor potential water requirements and severity of droughts.

More information will be available on www.dmcsee.eu



Jointly for our common future

U1 MARCH 2010

IN THIS ISSUE:

- 1. Introduction
- 2. Recent status of drought
- Drought monitoring one of central tasks of the DMCSEE project
- 4. Recent events
- 5. Forthcoming actions
- 6. Profile of 2 DMCSEE Partners







Profile of 2 DMCSEE Partners

EARS - Environmental Agency of Slovenia



IN THIS ISSUE:

- 1. Introduction
- 2. Recent status of drought

 Drought monitoring one of central tasks of the DMCSEE project

- 4. Recent events
- 5. Forthcoming actions

6. Profile of 2 DMCSEE Partners (1/2



The Environmental Agency of Slovenia is a body of the Ministry of the Environment and Spatial Planning. Its mission is to monitor, analyse and forecast natural phenomena and processes in the environment, and to reduce natural threats to people and property. EARS was established in 2001; at that time, Hydrometeorological institute and Seismology institute were included (among others) into the new organization. The following tasks are performed by the national services for meteorology, hydrology and seismology:

- + preserving natural resources, biodiversity and sustainable development;
- observing, analysing and forecasting natural phenomena and processes in the environment;
- + reducing the impact of natural hazards;
- ensuring legal protection and professional assistance to participants in environmental encroachment procedures;
- guiding change of national and personal values system in relation to the environment as well as influencing the value criteria for environmental encroachments;
- + ensuring high-quality environmental data for all target groups;
- raising the awareness of people and institutions about the environment and environmental issues.



EARS is DMCSEE project's lead partner and is consequently leading Wp1 (project management). Beside WP1 EARS is leading WP6 (start-up of the permanent DMCSEE) and is responsible for activities within other WPs: in WP2, EARS is responsible for the development of the GIS webbased application for drought products. In WP3 EARS will coordinate the preparation of SPI drought index, in WP 5 EARS will organise training workshops and coordinate the organisation of seminars and will assist AUA and OMSZ for activities within WP3 and WP4. EASR has some experience in drought monitoring from COST projects (COST 718 http://agromet-cost.bo.ibimet.cnr.it/ and COST 734 -). EARS has also organised workshops such as Roving Seminar on Crop-Yield Weather Modelling (coorganization with WMO, 1999, Ljubljana, Slovenia).

Jointly for our common future

(







Profile of 2 DMCSEE Partners

OMSZ - Hungarian Meteorological Service



The Hungarian Meteorological Service (OMSZ) is a central budget institution which was established in 1870. Being the national meteorological service of Hungary, it is responsible for supplying meteorological, atmospheric environmental and climate information, and for the provision of warnings about severe weather situations in Hungary. All this is based on the extended national and international infrastructures including the observational network over Hungary, the running of telecommunication and informatics system for obtaining all the meteorological Organization and the intensive co-operations with various international organisations on the research, development and operative activities. The further incomes of the HMS are ensured by commercial services, national and European Union projects.

OMSZ in DMCSEE project is the Leader of WP3 (Climatology and drought monitoring and mapping system). OMSZ is responsible for the preparation of climate data and maps and for the implementation of drought monitoring systems. Moreover, OMSZ is the Leader of WP5 (Capacity building trainings). In this function OMSZ is responsible for the organisation of thematic trainings on the gathering and processing of data and the organisation of seminars for end users.

Additionally, OMSZ participates in WP4 (Drought risk assessment) by making drought vulnerability estimates based on climatological and geomorphological data. OMSZ has some experience in preparation of climate data and also in the organisation of trainings on homogenization and interpolation.



Jointly for our common future



MARCH 2010

IN THIS ISSUE:

- 1. Introduction
- 2. Recent status of drought
- Drought monitoring one of central tasks of the DMCSEE project
- 4. Recent events
- 5. Forthcoming actions
- 6. Profile of 2 DMCSEE Partners (2/2







01 MARCH 2010

IN THIS ISSUE:

- 1. Introduction
- 2. Recent status of drought
- Drought monitoring one of central tasks of the DMCSEE project
- 4. Recent events
- 5. Forthcoming actions
- 6. Profile of 2 DMCSEE Partners

The project DMCSEE is co-financed by the EU through South East Europe Transnational Cooperation Programme



CONSORTIUM





NIMH National Institute of Meteorology and Hydrology (BULGARIA)







IHPS Slovenian Institute of Hop Research and Brewing *(SLOVENIA)*





UNSFA University of Novi Sad, Faculty of Agriculture, Department of Water Management

(SERBIA)



HMS Ministry for agriculture, forestry and water economy - Hydrometerological Service (FYROM)



VITUKI Environmental Protection and Water Management Research Institute (HUNGARY)







AUA Agricultural University of Athens (GREECE)



RHMSS Republic Hydrometeorological Service of Serbia (SERBIA)



Institute for Energy, Water and Environment (ALBANIA)

LEAD PARTNER

Environmental agency of Slovenia - EARS

CONTACT DETAILS

Gregor Gregori *Project coordinator* Environmental Agency of Slovenia Meteorological Office Vojkova 1b, 1000 Ljubljana, Slovenia

Tel.: +386 1 478 40 65 Fax.: +386 1 478 40 54 E-mail: info@dmcsee.eu

URL: www.dmcsee.eu

This publication [communication] reflects the views only of the author, and the South East Europe Programme Managing Authority cannot be held responsible for any use which may be made of the information contained therein.